

Eugenio Fantusati and Marco Baldi

Abu Erteila 2015: a preliminary report of the eighth excavation season

The eighth season of the Italian-Russian archaeological joint mission at Abu Erteila (Sudan) lasted from 17th November to 24th December 2015. In addition to co-directors Eugenio Fantusati (ISMEO) and Eleonora Kormysheva (IOS RAS), the campaign was attended by Richard Lobban (SSA), Juan Vicente Estigarribia (CEEMO), Maria Rita Varriale and Sergey Vetokhov (architects), Marco Baldi, Silvia Dall'Armellina, Maxim Lebedev, Sergey Malykh, Nedjud Hassan Bashier, Alla Troshina and Mikhail Yakomulskiy (archaeologists), Svetlana Malykh (pottery expert).

NCAM was represented by inspector Tysser Mohamed.

A NEW TEMPLE

Fieldwork 2015 confirmed the presence of a temple in the site, as already suggested by the results of the previous seasons: a 33 m2 broad excavation survey on kom II, realized to the north of the inquired area, yielded in fact the sacral core of such original complex, including a *naos* surrounded by an ambulatory on three sides (fig. 1).

The E-W *naos* (K 1030) has a rectangular plan sized 5.4 x 4.6 meters, and is entered from east through a passage 160 cm wide. It is defined by *adobe* walls of width between 94 to 110 cm and preserved until six courses as a maximum (fig. 2).¹ The occasional inclusion of red bricks in correspondence of the most stressed parts, especially corners and jambs,² was noted, whereas foundations appear lacking. Remains of white plaster till 2 cm wide cover the walls and traces of yellow pigment are preserved. Square stone slabs of irregular dimensions make the pavement of the room, as well as the avenue, 160 cm wide, running from the *naos* till the eastern limit of the actual survey.

The ambulatory surrounding the *naos* has width between 101 to 113 cm along its three sides. It is

delimited on north and south by E-W lateral walls flanking the stone avenue. The southern wall, 84 cm wide, is made from *adobe* masonry occasionally strengthened by red bricks,³ irregularly preserved up to six courses as maximum; it extends from west for 9.40 meters till an entrance, whose eastern jamb protrudes by 20 cm from the survey limit.

The northern wall, having the same width of 84 cm, intersects the delimitation of the survey. It shows a more regular combination of mud and red bricks, burnt material making upper courses and external facing of the *adobe* masonry. Fragmented red bricks – probably re-employed – define three foundation courses, protruding 16 cm from the external line of the wall.

Analogous foundations, protruding 28 cm from the internal face, supported the rear wall of the ambulatory, being 107 cm in width for 9 meters in length. It is made from *adobe* masonry, 70 cm wide, surmounting lower courses of red bricks.⁴ Burnt material was likewise used for making an exterior facing covered by white calcareous plaster, painted with red, yellow and blue pigments, preserved in an irregular stripe 3.20 meters long for 12 cm as maximum height.

The foundation structure of the wall intersects the actual northern limit of the survey, suggesting that the building extended northwards.

At the actual evidence, the rear wall of the ambulatory appears to be the northern extent of the western perimeter wall of the complex; its lesser width, equal to 80 cm, marks the discontinuity respect the original core including the *naos*. The perimeter wall is made from mud bricks courses surmounting a base in red bricks, which form the external protection facing and the foundations at the same time. Excavation work during the eighth season yielded its northernmost tract, 11 meters long, closing to west three lateral chapels, K 1027, K 1028 and K 1029, having rectangular plan but different N-S extension.⁵

¹ The mud bricks, laid according to alternating stretcher and header courses as usual, size 42 x 21 x 9 cm.

² Southern wall and jamb were partially destroyed during the making of two burial pits.

³ The eastern part of the wall was partially damaged by the excavation of a Christian epoch burial.

⁴ The red bricks size $34 \times 17 \times 9$ cm.

⁵ K 1027 is 4,5 meters extended, K 1028 2.08 meters, K 1029 2.74 meters.

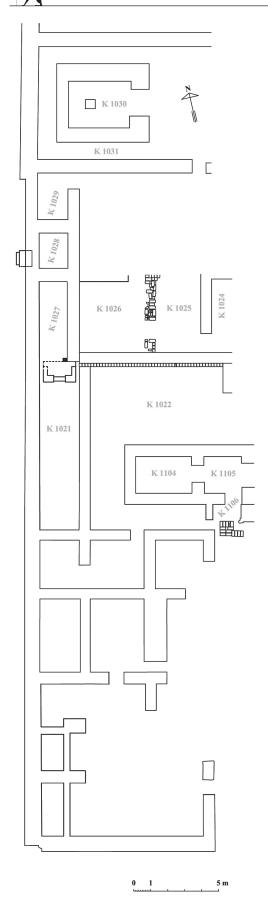


Fig. 1: Abu Erteila, Temple K 1000 (drawn by Maria Rita Varriale and Marco Baldi).

The three chapels are divided by partition walls, 80 cm in width, deprived of foundations.

A square door housing in basalt was observed to the eastern angle of the southern entrance to K 1027.⁶

So far, only the area flanking K 1027 was excavated to the east of these three chapels and three further rooms, K 1024, K 1025 and K 1026 disposed from east to west, were brought to light.

K 1024 and K 1025 are divided by a solidly built mud bricks wall,⁷ being 64 cm in width that runs in N-S direction for three meters saving a southern passage linking them.

Room K 1026, 16.4 m² broad, is closed to north and east by irregular red bricks walls,⁸ completed by occasional inclusions of mud pieces and bound with highly earth-like mortar, unable to assure good tie; the distribution of the collapsed material to the west of the eastern wall suggests that its destruction happened in a single moment. In addition to a northern passage, an eastern doorway, 111 cm wide, led to the room.

Though an enlargement of the excavated area appears necessary, the rough making of these masonries, as well as the building technique with no other evidences in the complex, suggest that the walls defining K 1026 were erected after the original core of the edifice as confirmed as well by the upper altitude of the red bricks threshold of the room.

The E-W wall closing these three rooms to south should be identified as the southern perimeter wall of the temple in its first building period:⁹ it is 65 cm in width, made from the combination of internal core in *adobe* and red bricks facing.

A basement protruding 21 cm, runs along the external face of such wall for its actually visible length, corresponding to 8.20 meters. This basement is 30 cm high above the grade plane, and covered by painted calcareous plaster being till to 1.5 cm in thickness.¹⁰

- 8 The red bricks size 34 x 17 x 7 cm.
- 9 The red bricks size 32 x 17 x 7 cm, whereas the damages of *adobe* did not allow to measure mud bricks. A tract of the internal face of the wall was made from red bricks, probably as result of a restoration.
- 10 The composition of the basement is partially hidden by the plaster; its height suggests the occurrence of three courses.

⁶ This housing sizes 25 x 20 cm, and holds a square hole measuring 8 x 7 x 2,5 cm.

⁷ The mud bricks size 30 x 15 x 7 cm. In the report of the seventh season the two rooms, initially interpreted as belonging to a new building, had been called K 1201 and K 1202 (see Fantusati et alii 2016, 137, fig. 2); after the eighth season, that allowed to assign them to K 1000, their marks have been changed.



The temple was later enriched by a multi-roomed southern annex, oriented N-S according to the actual excavation state, that was brought to light between the fourth and seventh excavation seasons.¹¹ The linking between the two building periods was assured by room K 1021, whose later erection respect the original core is clearly recognizable.

Structure K 1100

Structure K 1100, deprived of architectural connections with the complex, had been noted by the mission within the southeastern area of room K 1022 in the previous years, and newly brought to light during the eighth season. It is oriented in E-W direction and comprises two rectangular plan rooms (K 1104 and K 1105), that are respectively 7.4 and 5.3 m2 broad and linked through a passage 95 cm wide; their walls, whose width varies between 60 to 70 cm, present the usual combination of different clay materials with the exception of the jambs, made from red bricks, while the actual excavation level does not allow to recognize foundations. Both the rooms are floored with differently sized stone slabs. K 1105 shows an eastern passage, evidently leading to a room beyond the actual limit of the survey, and is entered from south through a small vestibule (K 1106).¹²




Fig. 2: Abu Erteila, Temple K 1000, Naos, View from above (photo Lebedev).



Fig. 3: Abu Erteila, Temple K 1000, Naos, Altar and offering table (photo Kormysheva).

The vestibule is closed to east by a wall whose southern corner brick is rounded and oriented towards south-west: it indicates that this wall originally delimited another room set beyond the eastern limit of the survey. The dating of K 1100 is unclear, nevertheless its attribution to the first building phase of the complex appears likely: the unusual extension and longitudinal N-S plan of K 1021, linking the original core and the southern annex of the temple, was in fact probably determined by the necessity to include in the structure K 1100. The stone floor may suggest as well the sacral nature of this structure, as noticed in the *naos* and *pronaos* of the temple. Moreover a possible destination of K 1100 to the popular devo-

¹¹ See the reports on excavation works on kom II in Fantusati 2013, Fantusati and Kormysheva 2014, Fantusati et alii 2016.

¹² The vestibule measures 1 m N-S x 1.5 m E-W.





Fig. 4: Abu Erteila, Temple K 1000, Naos, Stand (photo Fantusati).



They could have allowed the anchorage of a statue or another furnishing.¹⁵

Temple furnishings

Furnishings in the naos confirmed the sacral nature of the building. A ferricrete sandstone altar (fig. 3), set in axis with the entrance, was flanked on its northern side by a high stone stand destined to sustain a sacred boat (fig. 4), while a basement was in the southwestern corner of the room; a column drum, put on the stone floor behind the altar, was evidently not *in situ*. Moreover, two sandstone lion-headed

Fig. 5: Abu Erteila, Temple K 1000, Naos, Water spout (photo Kormysheva).

tion is suggested by the finding of votive objects, as a bronze ring bearing a gryphon,¹³ two sandstone lion statuettes¹⁴ and faience beads.

Three circular holes, aligned in E-W direction, were noted in the eastern area of K 1104; the holes, being 6 cm in diameter, are roughly evenly spaced.

water spouts (90 x 37 x 50 cm), originally placed on the roof of the temple to assure the outflow of the rains, were found; one of them was re-used to close the door of the naos in a later epoch (fig. 5).

¹³ Fantusati et alii 2016, fig. 8.

¹⁴ Fantusati and Kormysheva 2014, fig. 20.

¹⁵ For similar floor holes, made according to a regular scheme in the *naos* of the temple M 720 at Meroe, see Shinnie and Anderson 2004: 31, fig. 23.



The stand is 140 cm high and presents an approximately square cross-section of 26 x 20 cm at the top and 35 x 31 cm at the bottom. It was found in a inclined position between 391,91 and 391,32 meters above the sea level, after tearing down by the looters of the temple; it was originally fixed into the ground as suggested from the lower unworked portion, that was hidden in the pavement for a height of 22 cm. The object was discovered in good conditions with the exception of its upper part, partially broken, bounded by a cornice enriched, in correspondence of the eastern face, by a solar disk.

On the four faces, female figures in profile sustaining with their hands a starry sky can be seen. Each of them is standing on the representation of a palace and flanked by two vertical lines of Egyptian hieroglyphic texts. The scene represents a reproduction of the ritual *tw3-p.t*, 'the supporting of the sky', a ceremony very well attested both in Egypt and Nubia to represent the cosmic order and the union among the king and the divinities.¹⁶

Four cartouches, that allowed to date the building to the reign of Natakamani and Amanitore, appear on every side of the stand. The king's name is engraved twice: on the eastern and on the western face, where Kheperkare, his throne name, appears. The name of the queen can be read on the southern side while on the northern face, despite its bad conditions, Sorkror's cartouche has been recognized. The presence of Sorkror's name written in Egyptian hieroglyph, the first evidence till now found in Sudan, is one of the main attractions of the stand found at Abu Erteila.

The text, associated to the royal family, is repeated with few variants:

Well established on the Great Throne, O Isis, followed by the dedication honour of each personage.¹⁷

In order to preserve such finding, the stand was transferred to the National Museum in Khartoum in the course of the same day in which it was discovered, once completed its excavation and survey:¹⁸ it was 26th November 2015.¹⁹



Fig. 6: Abu Erteila, Temple K 1000, Fragment of decorated column (photo Kormysheva).



Fig. 7: Abu Erteila, Temple K 1000, Naos, Sandstone lion statuette (photo Fantusati).

The altar, found at a level of 391,22 meters, was cracked to a height of 97 cm; its square form is 52×52 cm width, and is crossed on each side by series of vertical incised lines and decorations in wavy form recalling a snake body. On the eastern surface of the altar the following dedication in Egyptian hiero-glyph was engraved:

King of Upper and Lower Egypt Natakamani, mistress Amanitore on the throne of father Rê.

In front of the altar's eastern face, an offering table, sized $32 \times 24 \times 7$ cm, was collocated on the pavement of the room confirming, together with several fragments referable to an offering tray, the relevant role of this worship space.

¹⁶ See Type B of Kurth 1975, 120-123. See also Aldenhoven 2014, 605-606.

¹⁷ For the role of Isis in the Nubian world see Kormysheva 2010: 134-154; Baldi 2016a.

¹⁸ The mission is deeply grateful to NCAM for the precious assistance offered in the course of the stand's transfer from Abu Erteila to Khartoum.

¹⁹ A more detailed analysis of the stand will be offered in a paper actually in press.



Columns

In addition to the several column drums and the open papyrus capital found in 2014, a new fragment sized 40x28 cm came to the light in the temple. Its decoration shows the king and a god represented shoulder to shoulder. The unknown divine personage is here reproduced holding in his right hand an ankh sign (fig. 6).

LITTLE STATUARY


A small sandstone statuette representing a crouched lion was discovered during the excavation of the naos. Deprived of the head, such object, whose dimensions correspond to 16,5 x 9,6 x 10,8 cm, has to be obviously reported to well diffused practices of popular devotion (fig. 7).²⁰



Fig. 8: Abu Erteila, Temple K 1000, Outer facing of the southern perimeter wall, Detail

WALL-PAINTINGS

Despite the poor conservation of the building, significant traces of wall-paintings have been noticed in correspondence of the exterior southern and western walls, while a unique internal sample has been observed. Their presence confirms how the complex may have been originally completely plastered and painted.



of the painting on plaster depicting sunbeams (photo Baldi).

Fig. 9: Abu Erteila, Temple K 1000, Outer facing of the southern perimeter wall, Detail of the painting on plaster depicting a solar disk flanked by an ibis and a sphinx (photo Fantusati).




Fig. 10: Abu Erteila, Temple K 1000, Two-steps structure to south of K 1027. Behind it, on the right, is visible on the planking level the square door housing put in correspondence of the entrance to K 1027 (photo Fantusati).

External murals

Moving from the east to the west, a sequence of large diagonal stripes flanks a central subject along the basement of the southern perimeter wall of the temple. The stripes, representing sunbeams, are realized through the chromatic variation of blue, white, black, yellow and red colours (fig. 8, colour fig. 2). The stripes are followed by the reproduction of false marble, whereas only two elements of the central subject are now clearly recognizable: an ibis and a winged sphinx preceding a circular form, perhaps a solar disk, both painted with a brown contour

(fig. 9). The ibis is shown in profile according to the Egyptian tradition. The sphinx, reproduced in standing position, shows a lion body and a feminine head surrounded by long hair and surmounted by a crown; from the back depart an impressive wing and a long tail. The south-western part of the wall is occupied by yellow and blue circular forms resembling a snake body. This motif runs along the wall, turns the angle of the building and then continues on the western perimeter of the temple.

²⁰ On this topic see Baldi 2016b.



Painted plaster also covered a red bricks two-steps structure set to south of the room K 1027, brought to light during the seventh season;²¹ a middle body is flanked by two slightly projected same-sized wings (fig. 10). It was decorated with the representation of two groups including human and divine personages collocated on both its lateral sides; of such figures only the legs and part of the feet are now visible. Furthermore the reproduction of bows can be noticed on the steps: they symbolized enemies of the kingdom that were crushed underfoot confirming the royal supremacy and the full control on all the dominions of the reign.

2016



Fig. 11: Abu Erteila, Temple K 1000, Inner facing of the southern perimeter wall, Detail of the painting on plaster depicting a human head (photo Fantusati).

Specimens	Colours	XRD Results
C1	GREEN	Quartz, Feldpars, Calcite, Cuprorivaite
	YELLOW	Kaolinite, Quartz, Calcite.
C3	YELLOW	Quartz, Feldpars, Calcite, Phyllosilicate
C4	YELLOW	Quartz, Phyllosilicate, Calcite.
C8	WHITE	Kaolinite, Quartz.
C9	YELLOW	Quartz, Feldpars, Calcite, Phyllosilicate
C10	RED	Quartz, Feldpars, Calcite, Phyllosilicate
C11	RED	Quartz, Feldpars, Calcite, Phyllosilicate
C13	YELLOW	Kaolinite, Quartz, Goethite, Calcite, Feldpars

Tab. 1: XRPD analyses of pigments on plaster (by Sodo, Casanova Municchia and Di Cosola).

Interior murals

The only known proof of paintings in the interior spaces of the temple is actually a human head, sized 9×13 cm, realized with ochre colour and placed in correspondence of the south-eastern corner of K 1025 (fig. 11). Most likely this figure was inserted in a line, actually disappeared, together with other components of a procession, as in the case of what is represented on the red bricks structure described above.

Archaeometry

Thirteen small fragments of collapsed murals from the temple have been analyzed in the laboratory "Spettroscopia Raman" of the Department of Sciences, "Roma Tre" University, in order to identify their molecular composition, combining investigations under SEM/EDS, X-ray powder diffraction and Raman spectroscopy.²² The results of the laboratory show the use of natural ochers for yellow and red pigments; copper and calcium silicates, typical of the "Egyptian blue", for blue with robin egg blue tone;²³ the white pigment is a white clay (kaolinite) with anatase traces.

Moreover, all pigments contain variable quantities of quartz, calcium silicates depending from raw materials availability and technical production (tab. 1).

Most of all the presence of calcium in all analyzed pigment could suggest that all the colours were completely englobed into the plaster carbonation process. This finding could indicate that all Abu Erteila's temple murals were frescoes and not simply temperas on wall.

²¹ Fantusati et alii 2016, 135.

²² The mission would like to thank Armida Sodo, Annalaura

Casanova Municchia and Iolanda Di Cosola for the really precious collaboration; more detailed reports on these analyses will be presented on forthcoming papers and on the proceedings volume of the 12th International Conference for Meroitic Studies (Prague, 5-9 September 2016). On Abu Erteila plaster see also Baldi et alii forthcoming.

²³ Samples of Egyptian blue have been already observed in Dangeil: see Sweek et alii 2012, 11.

Burials

Work on kom II yielded five intrusive pit burials; three of them were realized damaging building walls. The corpses, differently oriented, were not accompanied by grave goods.

In addition to the burials brought to light on both koms during the previous seasons, they confirm that the territory of Abu Erteila was re-used as funerary area in a late phase of its life-cycle. According to archaeometrical analyses performed on bones of a skeleton from kom I their dating between twelfth and thirteen centuries can be suggested.²⁴

Conclusions

To the light of what has been till now passed in review, we must underline most of all the unusual plan of the temple whose architectonic development, on the basis of our actual knowledges, can be compared only with Hamadab H 1000.

Future improvements of the archaeological researches will be so essential to clarify on one side the role of Abu Erteila temple in the religious context, on the other to define both the real extension and the planimetric trend of the structure.

Finally it appears too early, on the basis of the elements actually at our disposal, to indicate the divinity worshipped in the temple and to remount to the circumstances that conducted to the bad destruction of this new Meroitic building.

ZUSAMMENFASSUNG

Das Italienisch-Russische archäologische Projekt in Abu Erteila (Sudan) wurde nach einer internationalen Vereinbarung mit NCAM (National Corporation for Antiquities and Museums of Sudan) 2008 ins Leben gerufen. Das Projekt wird derzeit von ISMEO (International Association for Mediterranean and Oriental Studies), vom italienischen Außenministerium und von IOS-RAS (Russian Accademy of Sciences – Institute of Oriental Studies) unterstützt. Das Team arbeitet seit 2009 jährlich unter der Leitung von Eugenio Fantusati (ISMEO) und Eleonora Kormysheva (IOS-RAS) im Feld.

Abu Erteila ist ein Altertümerplatz nordöstlich von Shendi im Wadi el-Hawad, 9 km von Meroes Königsfriedhof und weniger als 5 km vom Ostufer des Nils bei Kabushiya entfernt. Der Boden besteht vor allem aus Sand, Kies und Sediment aus gelbem Sandstein. Das Gebiet ist flach bis auf zwei koms im Norden, flache Schutthügel, die Ost-West und Nord-Süd orientiert sind. Diese sind der Fokus der Untersuchungen. Nach derzeit vorliegenden Daten wurde Abu Erteila durchgehend von der meroitischen bis in die christliche Zeit bewohnt.

Georadar-Untersuchungen und Testschnitte führten zur Ausgrabung am Kom I (2009-2013), wo ein meroitischer Palast mit 19 Räumen aus Lehmziegeln und gebrannten Ziegeln entdeckt wurde. Zwei der Räume, in der Nordostecke platziert, können als Küche angesprochen werden, in der acht Töpfe in situ gefunden wurden. Fünf sekundäre Bestattungen wurden in diesem Gebiet in der christlichen Zeit eingebracht. Die in Rom vorgenommenen C14-Analysen von Holzkohle aus der Küche sowie menschlichen Knochen weisen darauf hin, dass das Gebäude aus dem 1. Jh. n. Chr. und die Bestattungen aus dem 12. Jh. n. Chr. stammen.

Während der letzten beiden Kampagnen lag das Augenmerk auf Kom II. Dort wurden Reste eines meroitischen Tempel aus der Zeit von Natakamani und Amanitore (1. Jh. v. – 1. Jh. n. Chr.) geborgen. Sein ungewöhnlicher Grundriss besteht aus einem Naos, der auf drei Seiten von einem Rundgang umgeben ist. Außerdem sind Seitenkapellen und ein großer südlicher Anbau vorhanden. Verschiedene Objekte sind Grundlage der Datierung des Komplexes – unter anderem Säulen, wenige Statuenreste, Kettenglieder, ein Kupferring und Bauschmuck.

Die wesentlichen Erkenntnisse der achten Kampagne (November – Dezember 2015) verdanken wir einem Ständer mit etwa quadratischem Querschnitt, der im Naos nahe einem noch in situ befindlichen Altar gefunden wurde. Jede Seite des Ständers trägt die eingeritzen Figuren von weiblichen Personen, die den Himmel stützen, sowie vertikale Zeilen eines Textes mit ägyptischen Hieroglyphen, der die Kartuschen von Natakamani, Amanitore und dem Kronprinz Sorkaror wiedergibt. Eine Widmung an das königliche Paar ist ebenso auf der Ostseite des Altars erhalten.

Im Gebiet von Abu Erteila wurden bereits mehrere christliche Bestattungen gefunden, die die Nachnutzung dieses Ortes als Begräbnisstätte in dieser späten Phase belegen.

References

- Aldenhoven, K., 2014, Kushite barque stands, in: Welsby, D., Anderson, J. (eds), The Fourth Cataract and Beyond. Proceedings of the 12th International Conference for Nubian Studies, Leuven – Parigi – Walpole, MA, 601-611.
- Baldi, M., 2010, Le decorazioni, in Fantusati, E., Kormysheva, E., Abu Erteila (Sudan), seconda campagna

²⁴ Fantusati et alii 2014c, 88.



archeologica della missione congiunta IsIAO - IOS RAS: un resoconto, Africa LXV, 1-4, 279-282.

- Baldi, M., 2012, Textiles, in Fantusati, E., Kormysheva, E., Malykh, S., Abu Erteila. Preliminary results of the Italian-Russian archaeological mission excavations, seasons 2009-2011, BzS 11, 52-53.
- Baldi, M., 2013, La ceramica, in Fantusati, E., 2013, Terza e quarta campagna di scavo ad Abu Erteila: risultati e prospettive, Rivista degli studi orientali LXXXV, 1-4, 237-43.
- Baldi, M., 2014, La ceramica, in Fantusati, E., Kormysheva, E., Quinta e sesta campagna di scavo ad Abu Erteila: rapporto preliminare, in: Fantusati, E., Baldi, M., (eds), Atti della Quarta giornata di Studi Nubiani – A Tribute to the Nubian Civilization, Rome, 20-33.
- Baldi, M., 2015, The Italian-Russian archaeological mission at Abu Erteila (Sudan): report of early five seasons 2009-2012, in: AA.VV., Archeologi in progress - Atti del Convegno, Catania 23-26 maggio 2013, Bologna, 222-232.
- Baldi, M., 2016a, Isis in Kush, a Nubian soul for an Egyptian goddess, in: D'Ascoli, A., Baldi, M. (eds), Renenutet/Isis Termouthis: diffusion of this anguiform deity from east to west, Journal of Intercultural and Interdisciplinary Archaeology 2015/2, 97-122.
- Baldi, M., 2016b, The journey to sacred experience in the Napatan-Meroitic world: pilgrimage and other expressions of popular devotion, in: Cavillier, G. (ed.), Sacerdoti, templi e dei. Atti del V Convegno di Egittologia, Genova, 7-8 ottobre 2015, Torino, 17-32.
- Baldi, M., Varriale, M.R., 2010, An Hypothetical 3d Reconstruction of the So-Called Church in Abu Ertelia, Africa LXV, 1-4, 284-288.
- Baldi, M., Bellatreccia, F., Sodo, A., Casanova Municchia, A., Gaeta, M., forthcoming, Archaeometry and new technologies in Kushite Nubia, in: Proceedings of 13th International Conference for Nubian Studies (Neuchâtel, 1-6 September 2014).
- Bellatreccia, F., Della Ventura, G., 2014, Analisi diffrattometriche di alcuni frammenti ceramici, in: Fantusati, E., Kormysheva, E., Quinta e sesta campagna di scavo ad Abu Erteila: rapporto preliminare, in: Fantusati, E., Baldi, M., (eds), Atti della Quarta giornata di Studi Nubiani – A Tribute to the Nubian Civilization, Rome, 33-36.
- Casanova Municchia, A., Baldi, M., Fantusati, E., Sodo, A., Addis, A., Artioli, G., Ricci, M.A., Secco, M., forthcoming, Characterization of Meroitic pottery (I–IV century AD) from Abu Erteila (Sudan), in: Proceedings of 1st International Conference on Metrology for Archaeology, Benevento, Italy, October 22-23, 2015.
- Fantusati, E., 2009a, Rapporto preliminare della prima missione archeologica dell'IsIAO ad Abu Erteila (stagione 2008-2009), Africa LXIV, 1-2, 139-145.

- Fantusati, E., 2009b, Excavations in Abu Erteila (season 2008-2009): a short preliminary report, BzS 10, 59-70.
- Fantusati, E., 2013, Terza e quarta campagna di scavo ad Abu Erteila: risultati e prospettive, Rivista degli studi orientali LXXXV, 1-4, 221-256.
- Fantusati, E., Kormysheva, E., 2010, Abu Erteila (Sudan), seconda campagna archeologica della missione congiunta IsIAO - IOS RAS: un resoconto, Africa LXV, 1-4, 268-283.
- Fantusati, E., Kormysheva, E., 2014, Quinta e sesta campagna di scavo ad Abu Erteila: rapporto preliminare, in: Fantusati, E., Baldi, M. (eds), Atti della Quarta giornata di Studi Nubiani – A Tribute to the Nubian Civilization, Rome, 1-48.
- Fantusati, E., Kormysheva, E., Lobban, R., Malykh, S., 2010, Excavations in Abu Erteila (season 2008-2009), Cultural Heritage of Egypt and Christian Orient 5, 14-42.
- Fantusati, E., Kormysheva, E., Malykh, S., 2012a, Abu Erteila. Preliminary results of the Italian-Russian archaeological mission excavations, seasons 2009-2011, BzS 11, 21-59.
- Fantusati, E., Kormysheva, E., Malykh, S., 2012b, GPR Survey and archaeological excavations at Abu Erteila (the Republic of Sudan), in: Sedov, A. (ed.), New research in archaeology and epigraphy of South Arabia and its neighbors. Proceedings of the Rencontres sabéennes 15 held in Moscow, May 25th-27th, 2011, Moscow, 165-208.
- Fantusati, E., Kormysheva, E., Malykh, S., 2014a, Survey in Abu Erteila: preliminary results, in: Welsby, D., Anderson, J. (eds), The Fourth Cataract and Beyond. Proceedings of the 12th International Conference for Nubian Studies, Leuven – Parigi – Walpole, MA, 739-757.
- Fantusati, E., Kormysheva, E., Malykh, S., 2014b, АБУ ЭРТЕЙЛА: НОВЫЙ АДМИНИСТРАТИВНЫЙ ЦЕНТРИМПЕРИИ МЕРОЭ (СЕВЕРНЫЙ СУДАН), Boctok (Oriens) 2, 121-141.
- Fantusati, E., Kormysheva, E., Malykh S. 2014c, Abu Erteila – An Archaeological Site in the Butana Region, in Lohwasser, A., Wolf, P. (eds), Ein Forscherleben zwischen den Welten – Zum 80. Geburtstag von Steffen Wenig, Berlin, 65-94.
- Fantusati, E., forthcoming, Architectural evidences from Abu Erteila, in Proceedings of 13th International Conference for Nubian Studies (Neuchâtel, 1-6 September 2014).
- Fantusati, E., Baldi, M., Bellatreccia, F., Sodo, A., Casanova Municchia, A., 2016, Report of the seventh excavation season at Abu Erteila, in: D'Ascoli, A., Baldi, M. (eds), Renenutet/Isis Termouthis: diffusion of this anguiform deity from east to west, Journal of Intercultural and Interdisciplinary Archaeology 2015/2, 133-146.

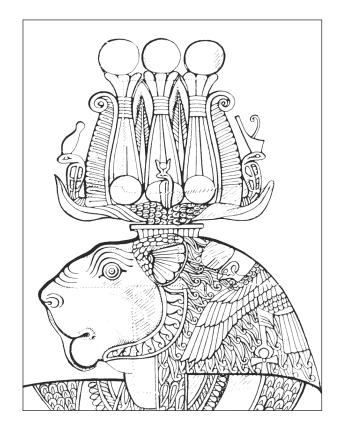


- Kormysheva, E., 2010, Gott in seinem Tempel: Lokale Zuge und Agyptische Entlehnungen in der geistigen Kultur des alten Sudan, Moscow.
- Kurth, D., 1975, Den Himmel Stützen. Die '*tw3-p.t*' Szene in den ägyptischen Tempeln der griechisch-römischen Epoche, Bruxelles.
- Shinnie, P.L., Anderson, J., 2004, The Capital of Kush 2. Meroe Excavations 1973-1984, Meroitica 20, Berlin.
- Sweek, T., Anderson, J., Tanimoto, S., 2012, Architectural Conservation of an Amun Temple in Sudan, Journal of Conservation and Museum Studies 10(2), 8-16.

Anzeige



Mitteilungen der Sudanarchäologischen Gesellschaft zu Berlin e.V.



Heft 27 2016



Herausgeber:	Sudanarchäologische Gesellschaft zu Berlin e.V. c/o Humboldt-Universität zu Berlin Institut für Archäologie Archäologie und Kulturgeschichte Nordostafrikas Unter den Linden 6 • 10099 Berlin
Verantwortlich für die Herausgabe:	Angelika Lohwasser
Layout & Satz:	Frank Joachim
Erscheinungsort:	Berlin
Internetpräsenz:	www.sag-online.de
Bankverbindung der SAG:	Deutsche Bank AG BIC DEUTDEDBBER IBAN DE36 1007 0024 0055 5508 00

Die Zeitschrift DER ANTIKE SUDAN (MittSAG) erscheint einmal im Jahr. Die in den Beiträgen geäußerten Ansichten geben nicht unbedingt die Meinung des Herausgebers wieder. Die "Richtlinien für Autoren" finden Sie unter www.sag-online.de, wir senden sie auf Anfrage auch gerne zu.

© 2016 Sudanarchäologische Gesellschaft zu Berlin e.V. Nachdruck, auch auszugsweise, nur mit Genehmigung der Gesellschaft.

Sudanarchäologische Gesellschaft zu Berlin e.V.

Angesichts der Tatsache, daß die globalen wirtschaftlichen, ökonomischen und politischen Probleme auch zu einer Gefährdung der kulturellen Hinterlassenschaften in aller Welt führen, ist es dringend geboten, gemeinsame Anstrengungen zu unternehmen, das der gesamten Menschheit gehörende Kulturerbe für künftige Generationen zu bewahren. Eine wesentliche Rolle bei dieser Aufgabe kommt der Archäologie zu. Ihre vornehmste Verpflichtung muß sie in der heutigen Zeit darin sehen, bedrohte Kulturdenkmäler zu pflegen und für ihre Erhaltung zu wirken.

Die Sudanarchäologische Gesellschaft zu Berlin e.V. setzt sich besonders für den Erhalt des Ensembles von Sakralbauten aus meroitischer Zeit in Musawwarat es Sufra/Sudan ein, indem sie konservatorische Arbeiten unterstützt, archäologische Ausgrabungen fördert sowie Dokumentation und Publikation der Altertümer von Musawwarat ermöglicht. Wenn die Arbeit der Sudanarchäologischen Gesellschaft zu Berlin Ihr Interesse geweckt hat und Sie bei uns mitarbeiten möchten, werden Sie Mitglied! Wir sind aber auch für jede andere Unterstützung dankbar. Wir freuen uns über Ihr Interesse!

Mitgliedsbeiträge jährlich: Vollmitglied: € 65.- | Ermäßigt: € 35.- | Student: € 15.- | Fördermitglied: mind. € 250.-

ISSN 0945-9502

Der antike Sudan. Mitteilungen der Sudanarchäologischen Gesellschaft zu Berlin e.V.

Kurzcode: MittSAG

Heft 27 • 2016

Inhaltsverzeichnis



Übersichtskarte
Editorial
Nachrichten aus Musawwarat
Claudia Näser Hugging the wall. New insights into the building history and the uselife of the Great Enclosure at Musawwarat
Nadine Nolde Tierknochenfunde der Grabungskampagne 2014 und 2015 in Musawwarat es-Sufra, Sudan
Yvonne Reimers "Völkerfreundschaft" im Sudan: Grabungsfotografien der 1960er Jahre aus Musawwarat unter kulturwissenschaftlicher Perspektive. Ein Projektbericht
Fritz-Hintze-Vorlesung
Bogdan Żurawski Between heaven and hell. Excavations at Banganarti, 2001-2013
Aus der Archäologie
Nader El-Hassanin and Aboualhassan Bakry SOP 1024 Site in Selima Oasis: The Lithic Material Analysis57
Angelika Lohwasser, Jana Eger & Tim Karberg Das Projekt Wadi Abu Dom Itinerary (W.A.D.I.) Kampagne 2016
Dieter Eigner W.A.D.I. heute. Rezente Siedlungen im Wadi Abu Dom, Erster Vorbericht
Eugenio Fantusati and Marco Baldi <i>Abu Erteila 2015: a preliminary report of the eighth excavation season</i> 99
VARIA
Miriam Lahitte <i>Skarabäen in Gala Abu Ahmed</i>
Alexey K.Vinogradov Gods in Boots. A Post Scriptum to 'The Many-Eyed Thinker from Meroe'
Tsubasa Sakamoto Soba and the Meroitic Southern Frontier
Tsubasa Sakamoto Stratigraphy and Absolute Chronology of Jebel Moya: A note on Michael Brass' recent interpretation
Joanna Then-Obłuska Early Makuria Research Project. Late antique beads and a Napatan amulet from the Early Makuria Phase II tumuli cemetery at El-Detti (about AD 450-550), Season 2015